ශී ලංකා පුජාතාන්තික සමාජවාදී ජනරජයේ ගැසට් පතුය The Gazette of the Democratic Socialist Republic of Sri Lanka

අංක 1,867 - 2014 ජුනි මස 13 වැනි සිකුරාදා - 2014.06.13 No. 1,867 – FRIDAY, JUNE 13, 2014

(Published by Authority)

PART IV (A) — PROVINCIAL COUNCILS

(Separate paging is given to each language of every Part in order that it may be filed separately)

	PAGE		PAGE
Proclamations, &c., by the Governors	 	Examinations, Results of Examinations, &c.	
Appointments, &c., by the Governors	 	Notices calling for Tenders	
Other Appointments &c.	 	Sale of Articles, &c.	 _
Provincial Councils Notifications	 462	Sale of Toll and Other Rents	 _
By-Laws	 	Miscellaneous Notices	
Posts - Vacant			

IMPORTANT NOTICE REGARDING ACCEPTANCE OF NOTICES FOR PUBLICATION IN THE WEEKLY "GAZETTE"

ATTENTION is drawn to the Notification appearing in the 1st week of every month, regarding the latest dates and times of acceptance of Notices for publication in the weekly Gazettes, at the end of every weekly Gazette of Democratic Socialist Republic of Sri Lanka.

All Notices to be published in the weekly Gazettes shall close at 12.00 noon of each Friday, two weeks before the date of publication. All Government Departments, Corporations, Boards, etc. are hereby advised that Notifications fixing closing dates and times of applications in respect of Post-Vacancies, Examinations, Tender Notices and dates and times of Auction Sales, etc. should be prepared by giving adequate time both from the date of despatch of notices to Govt. Press and from the date of publication, thereby enabling those interested in the contents of such notices to actively and positively participate please note that inquiries and complaints made in respect of corrections pertaining to notification will not be entertained after three months from the date of publication.

All notices to be published in the weekly Gazettes should reach Government Press two weeks before the date of publication i.e. notices for publication in the weekly Gazette of 04th July, 2014 should reach Government Press on or before 12.00 noon on 20th June, 2014.

Electronic Transactions Act, No. 19 of 2006 - Section 9

"Where any Act or enactment provides that any Proclamation, rule, regulation, order, by-law, notification or other matter shall be published in the Gazette, then such requirement shall be deemed to have been satisfied if such rule, regulation, order, by-law, notification or other matter is published in an electronic form of the Gazette.'

> P. H. L. V. DE SILVA, Acting Government Printer.

Department of Government Printing, Colombo 08, 01st January, 2014. This Gazette can be downloaded from www.documents.gov.lk



Provincial Councils Notifications

POLPITHIGAMA PRADESHIYA SABHA

Declaring as a developed area

IT is hereby notified for the public information that by virtue of powers vested in Regional Assistant Commissioner of Local Government by Sub-section (1) of Section 134 of Pradeshiya Sabha Act, No. 15 of 1987, I, M. M. Nandana S. Kumara Regional Assistant Commissioner of Local Government in Kurunegala Administrative District do hereby grant the approval for the following resolution adopted under the motion No. 6 at the General Meeting held on 31 January 2013 in the Pradeshiya Sabha Polpithigama by virtue of powers vested in the Pradeshiya Sabha and the said sub section of the said Act.

M. M. NANDANA S. KUMARA,
Assistant Commissioner of Local Government.
Kurunegala Administrative District.

At the Office of Assistant Commissioner of Local Government 21st May, 2014.

Resolution

By virtue of powers vested in Pradeshiya Sabha Act, No. 15 of 1987, Pradeshiya Sabha Polpithigama proposes that the area/areas situated within administration limits of Pradeshiya Sabha, Polpithigama described in the following schedule shall be accepted as developed village area/areas and action should be taken to get the approval of the Regional Commissioner of Local Government Kurunegala District for adoption of resolution of such acceptance.

SCHEDULE I

Following map indicates the areas with property bounded by,

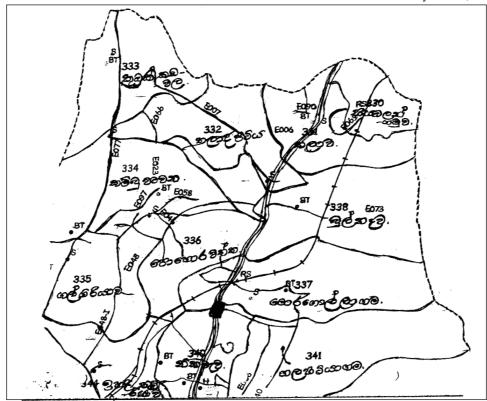
Starting point - the business place of Mr. B. M. C. Basnayake, on the Kurunegala Road in Moragollagama Town.

Thalawa Road on the North, business place of Mr. B. M. C. Basnayake on the East, Kurunegala Road on the

South, Reservation of Moragollagama Wewa on the West and Thalawa Road on the North.

Final point - House of Mr. P. B. Wijesundara.

House of Mr. P. B. Wijesundara on the East, Kurunegala Road on the South and Post Office on the West. Situated within the Grama Niladhari Division of the Administrative Limits of Pradeshiya Sabha, Polpithigama.



SCHEDULE II

Following map indicates the areas with property bounded by,

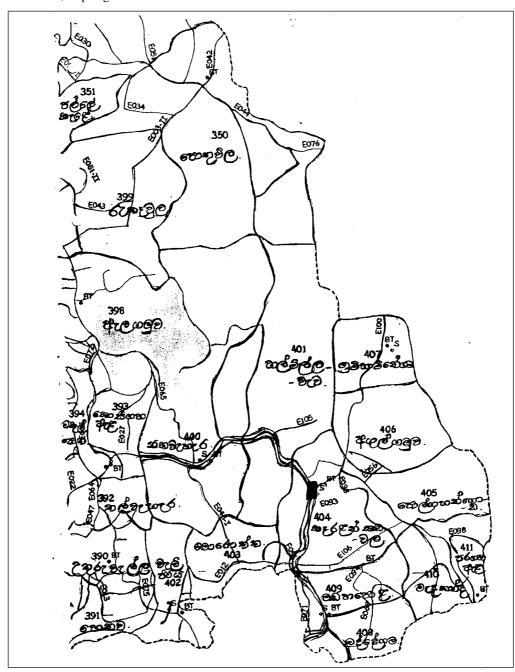
Starting point - Culvert No. 1/13 the of Pansiyagama Town.

Galatabendiwewa on the North, Delgahagedara on the South, Road towards Pansiyagama on the East, Road towards Rambe on the West

Final point - Culvert No. 5/11

Business place of Mr. W. M. Ranbanda on the East, Siyambalamulagaha Mula Gedara on the West, Road towards Pansiyagama on the North, Road towards Madahapola on the South.

Situated within the Grama Niladhari Division Keralankadawala 404 of the Administrative Limits of Pradeshiya Sabha, Polpithigama



SCHEDULE III

Following map indicates the areas bounded by,

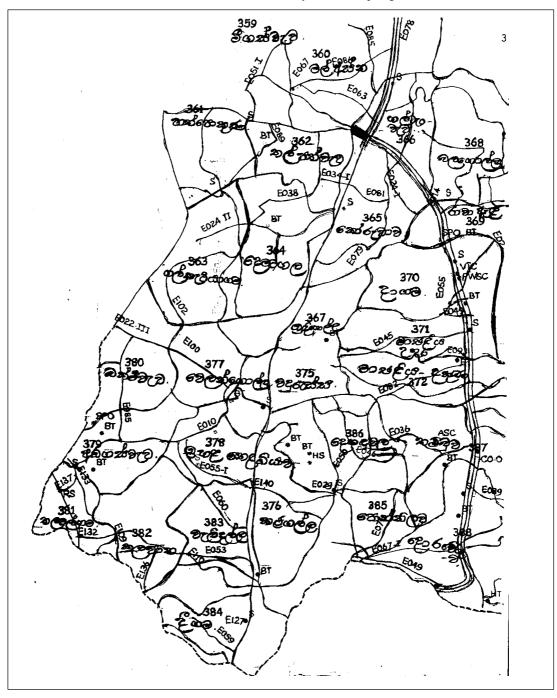
Starting point - Galtenwewa four road juction on Galtenwewa Maho Road.

Madagalla Road on the North, Kalugalla Road on the South, Maho Road on the West.

Final point - Kaduruwewa bridge

 $\label{eq:maho-Road} \mbox{Maho Road on the North, O/G Factory on the West, land of Mr. Piyadasa on the East, Reservation on Kaduruela on the South.}$

Situated within the Administrative Limits of Pradeshiya Sabha, Polpithigama



SCHEDULE IV

Following map indicates the areas with property bounded by

Starting point - Kimbulwana Oya Junction.

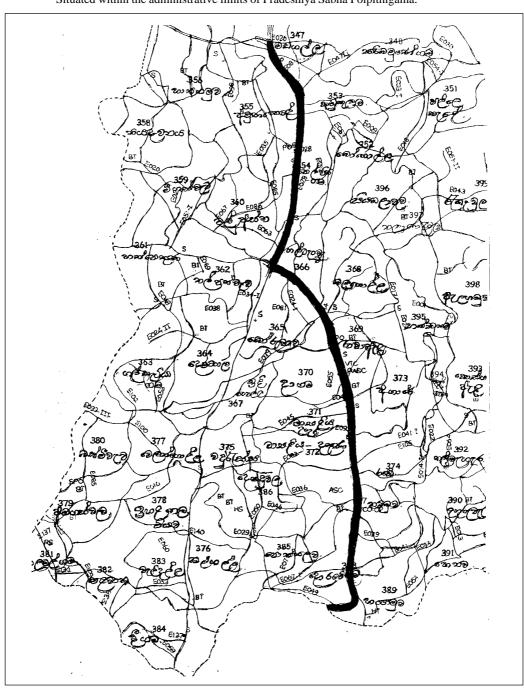
Kurunegala Road on the North, Kimbulwan Oya on the East, Madagalla Road on the South, Kimbulwana Oya on

the West

Final point - Madagalla four road junction.

Moragollagama Road on the North, Pradeshiya Sabha Road Welimuththawa on the East, Kurunegala Road on the South, Maho Road on the West.

Situated within the administrative limits of Pradeshiya Sabha Polpithigama.



SCHEDULE V

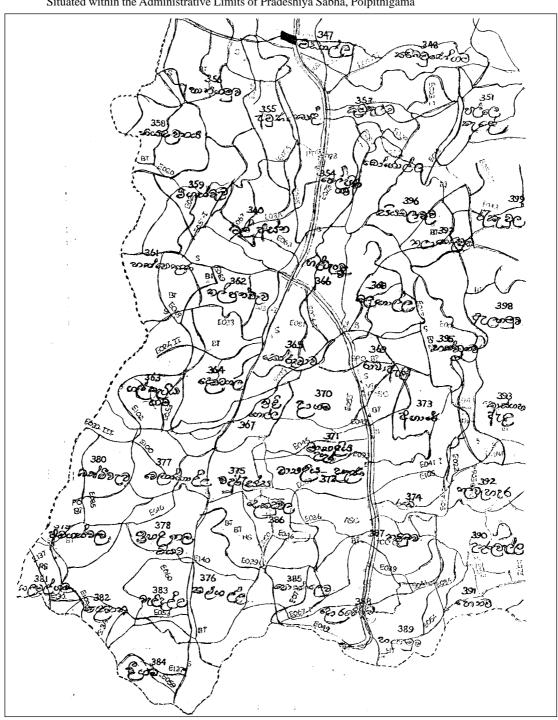
Following map indicates the areas with property bounded by

Starting point -Madagalla Four Road junction on Madagalla Maho Road.

> Moragollagama Road on the North, Pradeshiya Sabha Road Welimuththawa on the East, Road towards Kurunegala on the South, Maho Road on the West.

Final point Paddy field on the North, Pothuwepitiya Pradeshiya Sabha Road on the South, Road towards Madagala on the East, Maho Road on the West.

Situated within the Administrative Limits of Pradeshiya Sabha, Polpithigama



SCHEDULE VI

Following map indicates the area with property bounded by,

Starting point - Galtenwewa Four Road junction on the Galtenwewa Koruwawa Road.

Road towards Madagala on the North, Kalugala Road on the South, Kurunegala Road on the East, Road towards Maho on the West

Final point - House of Mrs. R. M. Ariyawathi on Galtenwewa, Hiripitiya Road.

Koruwawa School on the North, House of Mr. Ranawaka on the South, Road towards Kalugalla on the West, House of Mr. R. M. Mudiyanse on the East.

Situated within the administrative limits of Pradeshiya Sabha, Polpithigama

