N. B.- Gazette Extraordinary No. 2193/56 of 18.09.2020 was cancelled.



අංක 2,195 - 2020 සැප්තැම්බර් මස 25 වැනි සිකුරාදා - 2020.09.25 No. 2,195 - FRIDAY, SEPTEMBER 25, 2020

(Published by Authority)

# PART IV (B) – LOCAL GOVERNMENT

(Separate paging is given to each language of every Part in order that it may be filed separately)

	PAGE
Posts - Vacant	 
Examinations, Results of Examinations, &c.	 
Notices - calling for Tenders	 
Local Government Notifications	 1106
By-Laws	 —

	PAGE
Notices under the Local Authorities Elections Ordinance	 
Revenue & Expenditure Returns	 
Budgets	 
Miscellaneous Notices	 

## IMPORTANT NOTICE REGARDING ACCEPTANCE OF NOTICES FOR PUBLICATION IN THE WEEKLY "GAZETTE"

ATTENTION is drawn to the Notification appearing in the 1st week of every month, regarding the latest dates and times of acceptance of Notices for publication in the weekly *Gazettes*, at the end of every weekly *Gazette* of Democratic Socialist Republic of Sri Lanka.

All Notices to be published in the weekly *Gazettes* shall close at 12.00 noon of each Friday, two weeks before the date of publication. All Government Departments, Corporations, Boards, etc. are hereby advised that Notifications fixing closing dates and times of applications in respect of Post-vacancies, Examinations, Tender Notices and dates and times of Auction Sales, etc. should be prepared by giving adequate time both from the date of despatch of notices to Govt. Press and from the date of publication, thereby enabling those interested in the contents of such notices to actively and positively participate please note that inquiries and complaints made in respect of corrections pertaining to notification will not be entertained after **three months** from the date of publication.

All Notices to be published in the weekly *Gazette* should reach Government Press two weeks before the date of publication *i.e.* Notices for publication in the weekly *Gazette* of 16th October, 2020 should reach Government Press on or before 12.00 noon on 02nd October, 2020.

#### Electronic Transactions Act, No. 19 of 2006 - Section 9

"Where any Act or Enactment provides that any proclamation, rule, regulation, order, by-law, notification or other matter shall be published in the Gazette, then such requirement shall be deemed to have been satisfied if such rule, regulation, order, by-law, notification or other matter is published in an electronic form of the Gazette.".

Department of Govt. Printing, Colombo 08, 01st January, 2020. This Gazette can be downloaded from www.documents.gov.lk GANGANI LIYANAGE, Government Printer.

1105 - B 82062- 5,403 (09/2020)

## **Local Government Notification**

## PUJAPITIYA PRADESHIYA SABHA

### Notification under Sub section 24(1)A of Pradeshiya Sabha Act, No. 15 of 1987

IT is hereby notified in terms of Sub section 24(1) of a Pradeshiya Sabha Act, No. 15 of 1987 that the road mentioned in the following Schedule, is declared as a road belonging to Pujapitiya Pradeshiya Sabha, in the district of the Kandy, in the Central Province.

It is hereby notified that if there is any objection against the road by the so called land owners, who oppose are hereby announced to rover their ownership within one month of this notification published in the *Gazette*, in terms of Section 24(2) of Pradeshiya Sabha Act, No. 15 of 1987.

If there is any objection is not submitted within this period, it is hereby declared of the general public that the road mentioned in the Schedule is accepted and maintained as a road belongs to the Pujapitiya Pradeshiya Sabha.

Anura Fernando, Chairman, Pujapitiya Pradeshiya Sabha, Pujapitiya.

03rd September, 2020, Pujapitiya Pradeshiya Sabha, Pujapitiya.

01.	Name of the Road	:	Hewakambelutenne Colony Road
02.	Starting Point	:	Pahala Hingulwela Morankanda Road
03.	Finishing Point	:	Adjoining Mrs. K. G. Jayanthilatha's house
04.	Grama Niladhari Division	:	Pahala Hingulwela - 507
05.	Plan No.	:	11906 (Priyantha Punchihewa 30.06.2017)

#### SCHEDULE

Left Side	Right Side	Length of the Road (feet)	Width of the Road (feet)
01. Land belongs to Mr. W. P. G. Sumith Watagodapitiya	01. Land belongs to Mr. R. G. Jayasekera 02. Land belongs to Mr. W. G. Wijesinghe 03. Land belongs to Mr. K. G. Jayathilaka	214	08

01. Name of the Road: Ankumbura Pallegama Aramba Road02. Starting Point: Rajamaha Viharaya, Ankumbura03. Finishing Point: Aramba Village04. Grama Niladhari Division: Ankumbura South - 53205. Plan No.: 1186 (G. Jayanath Amarasena - 23.10.2012)

Left Side	Right Side	Length of the Road (feet)	Width of the Road (feet)
<ul> <li>01. Land belongs to Mr. W. A. W. G. Samaranayake</li> <li>02. Land belongs to Mrs. T. K. W. G. Ariyawathie</li> <li>03. Land belongs to Mrs. K. M. Karunawathie</li> <li>04. Land belongs to Mrs. M. H. G. Punchi Menika</li> <li>05. Land belongs to Mrs. K. M. Karunawathie</li> </ul>	<ul> <li>01. Land belongs to Mr. W. A. W. G. Samaranayake</li> <li>02. Land belongs to Mrs. T. K. W. G. Ariyawathie</li> <li>03. Land belongs to Mrs. K. M. Karunawathie</li> <li>04. Land belongs to Mrs. M. H. G. Punchi Menika</li> <li>05. Land belongs to Mrs. K. M. Karunawathie</li> </ul>	950	08

## SCHEDULE

01. Name of the Road	: Road up to Welgaala via Tennekumbura
02. Starting Point	: Hattonassa Road

05. Plan No.

- : Hattonassa Road
- 03. Finishing Point : House
- 04. Grama Niladhari Division : Pallegama 534
  - : 13497 (Priyantha Punchihewa 25.01.2020)

## SCHEDULE

Left Side	Right Side	Length of the Road (feet)	Width of the Road (feet)
<ul> <li>01. Ankumbura Rajamaha Viharaya</li> <li>02. Land belongs to Mr. I. G. A. Samaranayake</li> <li>03. Land belongs to Mr. R. M. S. C. Rajapakse</li> <li>04. Land belongs to Mr. M. M. Cyril Kulathunga</li> </ul>	<ul> <li>01. Land belongs to Mr. D. P. Piyasena</li> <li>02. Land belongs to Mrs. A. M. Vasantha Kumari</li> <li>03. Land belongs to Mr. R. M. T. K. G. Nawaratna Banda</li> </ul>	365	08

01.	Name of the Road	:	Subway of Ginigath - ela Road
02.	Starting Point	:	Ginigath-ela Road
03.	Finishing Point	:	Mr. Pradeep Dananjaya's house
04.	Grama Niladhari Division	:	Wewala - 504
05.	Plan No.	:	3663 (M. A. C. Dissanayake - 23.07.2018)

## SCHEDULE

Left Side	Right Side	Length of the Road (feet)	Width of the Road (feet)
<ul><li>01. Land belongs to Mrs. P. G. Kusumalatha</li><li>02. Land belongs to Mr. Indika Udagedera</li></ul>	<ul><li>01. Land belongs to Mr. Jagath Gunathunga</li><li>02. Land belongs to Mr. Pradeep Dananjaya</li></ul>	150	08

	කාටස - ශී ලංකා පුජාතාන්තික සමාජවාදී ජනරජයේ ගැසට් පතුය - 2020.09.25 – GAZETTE OF THE DEMOCRATIC SOCIALIST REPUBLIC OF SRI LANKA – 25.09.2020
<ol> <li>Name of the Road</li> <li>Starting Point</li> <li>Finishing Point</li> <li>Grama Niladhari Divi</li> </ol>	<ul> <li>Subway of Golagammana Eeriyagas-anga</li> <li>Eeriyagas-anga Road</li> <li>Eeriyagas-anga Road</li> <li>Gallella - 492</li> </ul>
05. Plan No.	: 3709 (D. M. A. C. Dissanayake 07.09.2018)

#### SCHEDULE

Left Side	Right Side	Length of the Road (feet)	Width of the Road (feet)
<ul> <li>01. Land belongs to Mrs. G. G. Chandralatha</li> <li>02. Land belongs to Mr. P. M. G. D. N. K. Abeyratna</li> <li>03. Land belongs to Mrs. G. G. Ramani Wickramasinghe</li> <li>04. Land belongs to Mr. G. G. I. Senaviratna</li> <li>05. Land belongs to Mr. K. A. Jayasundara</li> </ul>	<ul> <li>01. Land belongs to Mr. G. G. S. Wijetunga</li> <li>02. Land belongs to Mr. A. K. Ratnayake</li> <li>03. Land belongs to Mrs. R. G. Violet</li> <li>04. Land belongs to Mr. D. K. J. N. Alwis</li> <li>05. Land belongs to Mr. C. T. Karunaratna</li> </ul>	378	08

01.	Name of the Road	:	Medi Aramba Road
02.	Starting Point	:	From Jalamankada Road, Halgolla
03.	Finishing Point	:	Harankahawa - Bokkawala Main Road
04.	Grama Niladhari Division	:	Harankahawa - 494
05.	Plan No.	:	19281 (Ranjith Weerasingha - 14.07.2019)

#### SCHEDULE

Left Side	Right Side	Length of the Road (feet)	Width of the Road (feet)
<ul> <li>01. Land belongs to Mr. B. M. Bandaranayake</li> <li>02. Land belongs to Mrs. H. M. Yasomenike</li> <li>03. Land belongs to Mr. M. G. C. Dayaratna</li> <li>04. Land belongs to Mr. M. G. M. Karunatillake</li> </ul>	<ul> <li>01. Land belongs to Mr. Vajira Nawaratne</li> <li>02. Land belongs to Mr. U. R. Ratnayake</li> <li>03. Land belongs to Mr. S. Basnayake</li> <li>04. Land belongs to Mr. U. Basnayake</li> <li>05. Land belongs to Mr. C. Basnayake</li> <li>06. Land belongs to Mr. M. G. C. Dayaratna</li> </ul>	278	06

09-579/2

## PUJAPITIYA PRADESHIYA SABHA

#### Notification under Sub section 24(3)(b) of Pradeshiya Sabha Act, No. 15 of 1987

IN terms of Section 24(1)b of the Pradeshiya Sabha Act, No. 15 of 1987, read along with Section Two of the Provincial Councils Act, (Consequential Provisions) No. 12 of 1989, acting under Section 24(1)(a) of the Pradeshiya Sabha Act, No. 15 of 1987, any objections were responded on the roads, mentioned in the Schedule below, which were published in the Part IV(a) of the *Gazette* of the Democratic Socialist Republic of Sri Lanka, numbered 2179 and dated 04.06.2020, will be considered the roads belongs to the Pujapitiya Pradeshiya Sabha.

## Anura Fernando, Chairman, Pradeshiya Sabha Pujapitiya.

Pujapitiya Pradeshiya Sabha, Pujapitiya, 03rd day of September, 2020.

01.	Name of the Road	:	Madadeniya Meewewewatta Road
02.	Starting Point	:	Pujapitiya Medawala Road
03.	Finishing Point	:	Land belongs to Mr. Sumanadasa
04.	Grama Niladhari Division	:	No. 511, Madadeniya
05.	Plan No.	:	13266 (Priyantha Punchihewa 19.08.2019)

## SCHEDULE

Left Side of the Road (feet)	Right Side of the Road (feet)	Width	Length
01. Land belongs to Mrs. A. G. Gnanalatha	01. Land belongs to Mr. A. B. Wijesinghe	"5-0"	"200"
02. Land belongs to Mr. A. G. Nandasena	02. Land belongs to Mr. A. G. Nandasena		
03. Mrs. Samanthi Goonawardhana	03. Land belongs to		
04. Land belongs to	Mr. P. K.G. Sumanadasa		
Mr. P. K. G. Sumanadasa			

01.	Name of the Road	:	Panawellagahamula Road
02.	Starting Point	:	Matibokka Harankahawa Road
03.	Finishing Point	:	Land belongs to Mr. S. A. Kaarunaratna
04.	Grama Niladhari Division	:	No. 497, Pathirada
05.	Plan No.	:	11404 (Priyantha Punchihewa 27.10.2016)

### SCHEDULE

Left Side of the Road (feet)	Right Side of the Road (feet)	Width	Length
01. Land belongs to Mr.K. G. Nimal	<ul><li>01. Land belongs to Mr. Asela Karunaratna</li><li>02. Land belongs to Mr. K. T. R. P. Asela</li><li>03. Land belongs to Mr. S. A. Karunaratna</li></ul>	"04-0"	"205.0" feet

01.	Name of the Road	:	Road up to Kaluwaragaha Ela
02.	Starting Point	:	Sri Wardhanaramaya, Alawatta
03.	Finishing Point	:	Paddy Threshing field of Kaluwaragaha ela
04.	Grama Niladhari Division	:	No. 538, Alawatta
05.	Plan No.	:	14278 (T. B. S. Sangarandeniya 10.07.2019)

Left Side of the Road (feet)	Right Side of the Road (feet)	Width	Length
<ul> <li>01. Alawatta Sri Wardhanaramaya</li> <li>02. Land belongs to Mr. M. G. Suriyadeva</li> <li>03. Land belongs to Mr. M. G. Sinhapala</li> <li>04. Land belongs to Mr. Dhammika Jayaratna</li> </ul>	<ul> <li>01. Land belongs to Mr. M. R. M. Rushdeen</li> <li>02. Land belongs to Mrs. I. M. Bandaramenike</li> <li>03. Land belongs to Mr. G. G. N. Wijesooriya</li> <li>04. Land belongs to Mr. S. G. Thilakaranna</li> <li>05. Land belongs to Mrs. Gayani Dharmakeerthideva</li> <li>06. Alawatta Sri Wardhanaramaya</li> <li>07. Land belongs to Mrs. M. G. Sooriyadeva</li> <li>08. Land belongs to Mr. Dhammika Jayaratna</li> </ul>	"2.45" m	"690.0" m

## SCHEDULE

01.	Name of the Road	:	Rambukewela Kaluwadeniya Road
02.	Starting Point	:	From Ruppawatta to Kabalgastenna Road
03.	Finishing Point	:	Land belongs to Mr. W. G. Samarawijaya
04.	Grama Niladhari Division	:	No. 517, Rambukewela
05.	Plan No.	:	11756 (Priyantha Punchihewa 04.04.2017)

## SCHEDULE

Left Side of the Road (feet)	Right Side of the Road (feet)	Width	Length
01. Land belongs to Mr. R. M.	01. Land belongs to Mrs. D. M.	"10-0"	"2157.0"
Goonawardna	Bisomenike		
02. Land belongs to Mr. B. M. Podibanda	02. Land belongs to Mr. S. H. M. K.		
03. Land belongs to Mrs. B. M. G.	Herath		
Podimenike	03. Land belongs to Mr. B. M. K.		
04. Land belongs to Mr. D. M. Ubesekera	Balasuriya		
05. Land belongs to Mr. D. M. Susuantha	04. Land belongs to Mrs. R. M. N.		
Bandara	Kumarihamy		
06. Land belongs to Mr. D. M. Ubesekera	05. Land belongs to Mr. W. G.		
07. Land belongs to Mrs. B. M.	Samaravijiaya		
Ukkumenike			
08. Land belongs to Mr. S. H. M. K. Herath			
09. Land belongs to Mr. B. M. K.			
Balasooriya			
10. Land belongs to Mrs. R. M. N.			
Kumarihamy			

01	Name of the Road	:	Golegammana Baananga Road
02	Starting Point	:	Bokkawala Arambakade Road
03	Finishing Point	:	Village limit of Golegammana
04	Grama Niladhari Division	:	No. 492, Galllella
05	Plan No.	:	12720 (Priyantha Punchihewa 29.08.2018)

## SCHEDULE

Left Side of the Road (feet)	Right Side of the Road (feet)	Width	Length
01. Land belongs to Mr. G. G. Karunaratna 02. Land belongs to Mr. P. D. Kularatna	01. Land belongs to Mr. K. G. Amarasena	"10-0"	"195"

01.	Name of the Road	:	Sub Way of Medagoda Lane
02.	Starting Point	:	Medagoda Lane
03.	Finishing Point	:	Land belongs to M. G. Punchi Ethana
04.	Grama Niladhari Division	:	No. 513, Madagoda
05.	Plan No.	:	13304 (Priyantha Punchihewa 29.08.2019)

## SCHEDULE

Left Side of the Road (feet)	Right Side of the Road (feet)	Width	Length
<ul> <li>01. Land belongs to Mrs. M. H. G. R. C. Nawaratna</li> <li>02. Land belongs to Mrs. M. G. Punchi Ethana</li> </ul>	<ul> <li>01. Land belongs to Mrs. M. A. S. Malalahetti</li> <li>02. Land belongs to Mrs. Indra Michal</li> <li>03. Land belongs to Mrs. M. H. G. Karunaratna</li> </ul>	8"	180"

01	. Name of the Road	:	The sub way entering to the Village Council road adjoining the house belongs to
			Mr. K. T. M. Wijeratne from the Galkanda - Morankanda Main Road
02	. Starting Point	:	Galkanda - Morankanda (Rambukewala) Road
03	. Finishing Point	:	Adjoining the house belongs to Mr. K. T. M. Wijeratne
04	. Grama Niladhari Division	:	No. 523 - Galkanda
05	. Plan No.	:	11922 (Priyantha Punchihewa 09.07.2017)

## SCHEDULE

Left Side of the Road (feet)	Right Side of the Road (feet)	Width	Length
01. Land belongs to Mr. W. W. M. J.	01. Land belongs to Mr. W. W. M. J.	8"	500"
Kumara Weerasinghe	Kumara Weerasinghe		
02. Land belongs to Mr. D. K. G. Priyantha	02. Land belongs to Mr. D. K. G.		
Kotuwegedera	Priyantha Kotuwegedera		
03. Land belongs to Mr. K. T. M. Wijeratne	03. Land belongs to Mr. K. T. M.		
	Wijeratne		

1112	1 ((40) 0 000		- ශී ලංකා පුජාතාන්තික සමාජවාදී ජනරජයේ ගැසට් පතුය - 2020.09.25 ETTE OF THE DEMOCRATIC SOCIALIST REPUBLIC OF SRI LANKA – 25.09.2020
01.	Name of the Road	:	The road up to the Vipassana Meditation Centre adjoining Weluwana Vidyalaya in Ihalamulla
02.	Starting Point	:	Ihalamulla - Alawathuwala Main Road
03.	Finishing Point	:	The land belongs to Mr. D. G. D. Edirisinghe in Nagollawatta
04.	Grama Niladhari Division	:	No. 529 - Dehiwatta
05.	Plan No.	:	11974 (Priyantha Punchihewa 01.08.2017)

#### SCHEDULE

Left Side of the Road (feet)	Right Side of the Road (feet)	Width	Length
<ul> <li>01. Land belongs to Mr. M. E. Gunasoma</li> <li>02. Land belongs to Mr. R. D. N. Rajapakse</li> <li>03. Land belongs to Mr. R. D. P. Rajapakse</li> <li>04. Land belongs to Mr. R. D. A. Rajapakse</li> <li>05. Land belongs to Mr. D. G. D. Edirisinghe</li> </ul>	<ul> <li>01. Land belongs to Mr. R. D. N. Rajapakse</li> <li>02. Land belongs to Mr. E. D. Wijetunga</li> <li>03. Land belongs to Mr. R. D. N. Rajapakse</li> </ul>	12"	1336"

01.	Name of the Road	:	Kosgollawatha Road
02.	Starting Point	:	Hingulwala - Bokkawala Road
03.	Finishing Point	:	Land belongs to R. G. C. P. Kumara, Mrs. U. W. S. Somawathi
04.	Grama Niladhari Division	:	Pahala Hingulwala
05.	Plan No.	:	11708 (Priyantha Punchihewa 16.03.2017)

## SCHEDULE

Left Side of the Road (feet)	Right Side of the Road (feet)	Width	Length
01. Land belongs to Mr. P. G. Piyatissa	01. Land belongs to Mrs. W. G. S.	6"	561"
02. Land belongs to Mr. A. G. Somasiri	Karunaratna		
03. Land belongs to Mr. W. G. S.	02. Land belongs to Mr. P. G. Piyatissa		
Karunaratna	03. Land belongs to Mr. P. G. W. Kumara		
04. Land belongs to Mrs. U. W. G.	04. Land belongs to Mr. P. G. P. K.		
Somawathi	Wijeratna		
	05. Land belongs to Mrs. P. S. N.		
	Wijeratna		
	06. Land belongs to Mr. R. S. C. P. Kumara		

09-579/1

1112

## MAWANELLA PRADESHIYA SABHA

## Informing under Section 21(1) and 24(2) of the Pradeshiya Sabha Act, No. 15 of 1987

THIS is inform that according Socialist Republic of Sri Lanka Gazette publication of No. 2131 on the date of 12th July of December 2019 under the Provincial Council informative order by the Mawanella Pradeshiya Sabha according to the 1987 Pradeshiya Sabha Act of 15 and article of 24(1) and 24(2) decleration of ownership of road those are belongs to Pradeshiya

Sabha were registered give information in the Schedule 01 further on any objection the roads are owned entitled to mantain by Sabha.

CHANDANA KUMARA JAYAWANDALA, Chairman, Pradeshiya Sabha Mawanella.

Office of Mawanella Pradeshiya Sabha, 30th of June 2020.

## SCHEDULE 01

- Thennegedara Watta Road	
- From the Mederigama Roa	d
- To the end of Thennegedar	a Watta Land
- 27 B Rukulagama	
- Length 87.6785 meter	Width - 3.05 meter
	<ul><li>From the Mederigama Roa</li><li>To the end of Thennegedar</li><li>27 B Rukulagama</li></ul>

Names of the land and their owners that lies to the left of the road from the start to the end :

#### Name of owners

## Name of the land

G. V. A. S. M. Perera	Thennegedara Watta
A. M. P. K. Herath	Thennegedara Watta
K. R. Amarasinghe	Thennegedara Watta
N. Edirisinghe	Thennegedara Watta
W. A. L. Renuka Kumari	Thennegedara Watta

Names of the land and their owners that lies to the right of the road from the start to the end :

Name of owners	Name of the land
H. R. Punchi Banda	Ankiliwitiya Attikkagahamulawatta
G. V. A. S. M. Perera	Thennegedara Watta
T. A. V. Gunawardana	Thennegedara Watta
R. W. S. D. Wijesinghe	Thennegedara Watta
R. W. G. Podimenike	Thennegedara Watta

P. INDRANI MALLIKA PLAN NO 4410/A/18 LICENSED SURVEYOR Heeyawala 8000 Land of H.R. Puchi Banda Land of G.V.A.S Malkanthi Pererac<sup>0</sup> 11980 To Mederigama Land of .G.V.A.S.M Perera Land of T.A.V Gunawardana Land of A.M.P.K Herath 8 Land of R.W.S.D Wijesinghe 76.4805 Land of R.W.G Podimenike Land of K.R Amarasinghe Land of N.Edirisinghe Land of W.A.L Renuka Kumari සතා ජායා පිටසකය මෙම හනකින කැම් 107 20 Scale 1:1000 මාවතාදල ල දාදේශීය නොදී OF AN ALLOTMENTS OF LAND CALLED TENNEGEDARA WATTE ROAD SITUATED IN THE VILLAGE OF MEDERIGAMA MEDA PATTU GALBODA KORALE KEGALLA DISTRICT, SABARAGAMUWA PROVINCE. CONTAINING IN EXTENT P. INDRANI MALLIKA HECTARE LOT NO A. Sq.Feet . P R Registered Licence Surveyor 2nd Mile Post 11.18 0.0283 0 0 3043.75 1 Heeyawala Handessa 081-5677115 Bounded as described above P. INDRANI MALLIKA LICENSED SURVEYOR SURVEYED ON 14 JUNE 2018

1114

09-248/1

#### MAWANELLA PRADESHIYA SABHA

## Informing under Section 21(1) and 24(2) of the Pradeshiya Sabha Act, No. 15 of 1987

THIS is inform that according Socialist Republic of Sri Lanka Gazette publication of No. 2153 on the date of 06th of December 2019 under the Provincial Council informative order by the Mawanella Pradeshiya Sabha according to the 1987 Pradeshiya Sabha Act of 15 and article of 24(1) and 24(2) deceleration of ownership of road those are belongs to Pradeshiya Sabha were registered give information in the Schedule 02 further on any objection the roads are owned entitled to mantain by Sabha.

> CHANDANA KUMARA JAYAWANDALA, Chairman, Pradeshiya Sabha Mawanella.

Office of Mawanella Pradeshiya Sabha, 30th of June 2020.

#### SCHEDULE 02

Name of the Road -	-	Welakuliya shop to Raja	maha Viharaya (Mawela Gallen Rajamaha Vihara Road)
The road from starts to end -	-	The road from Welakuli	ya shop to Rajamaha Viharaya
Grama Niladhari Division -	-	25D Mawela	
The Length and Width of the Road -	-	Length: 1343.38 feet	Width : 10 feet

The names of land owner and lands of left side of the road start to end :

Name of the Land owner

Ven. Amunugama Rajaguru Vipassi Himi

The names of land owner and lands of right side of the road start to end :

Name of the Land owner

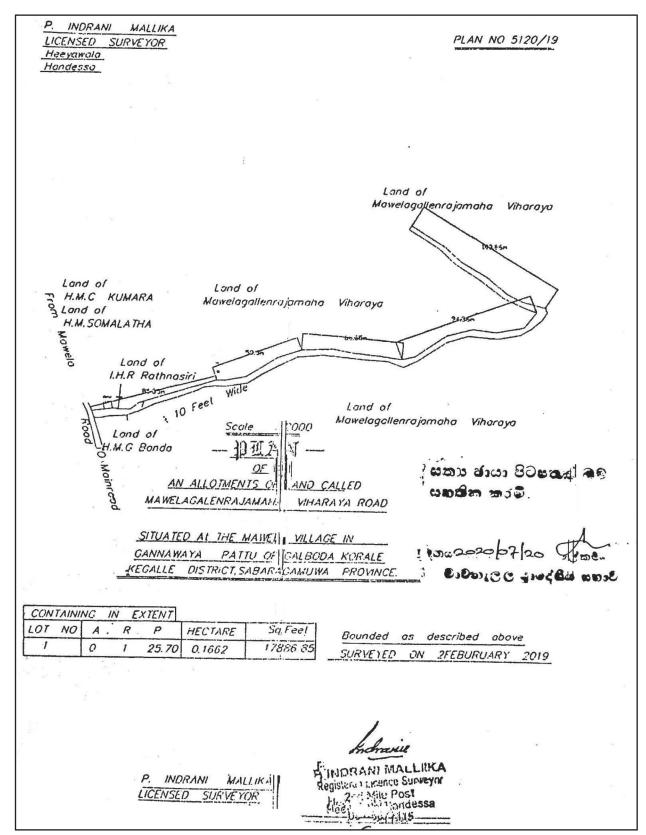
Ven. Amunugama Rajaguru Vipassi Himi

Mawela Gallen Rajamaha Vihara land

Name of Lands

Mawela Gallen Rajamaha Vihara land

Name of Lands



<sup>1116</sup> 

09-248/2

#### MAWANELLA PRADESHIYA SABHA

#### Informing under Section 21(1) and 24(2) of the Pradeshiya Sabha Act, No. 15 of 1987

THIS is inform that according Socialist Republic of Sri Lanka *Gazette* publication of No. 2153 on the date of 06th of December 2019 under the Provincial Council informative order by the Mawanella Pradeshiya Sabha according to the 1987 Pradeshiya Sabha Act of 15 and article of 24(1) and 24(2) deceleration of ownership of road those are belongs to Pradeshiya Sabha were registered give information in the Schedule 05 further on any objection the roads are owned entitled to maintain by Sabha.

CHANDANA KUMARA JAYAWANDALA, Chairman, Pradeshiya Sabha Mawanella.

Office of Mawanella Pradeshiya Sabha, 30th of June 2020.

#### SCHEDULE 05

Name of the Road- The road from Mawanella Rambukkana main road to Kurukudawaththa RoadThe road from start to end- The road from Mawanella Rambukkana main road to Kurukudawaththa RoadGrama Niladhari Division- Keppetipola DivisionLength and Width of Road- Length : 280 feet

The names of land owner and lands of left side of the road start to end :

Name of the land owner

Name of lands

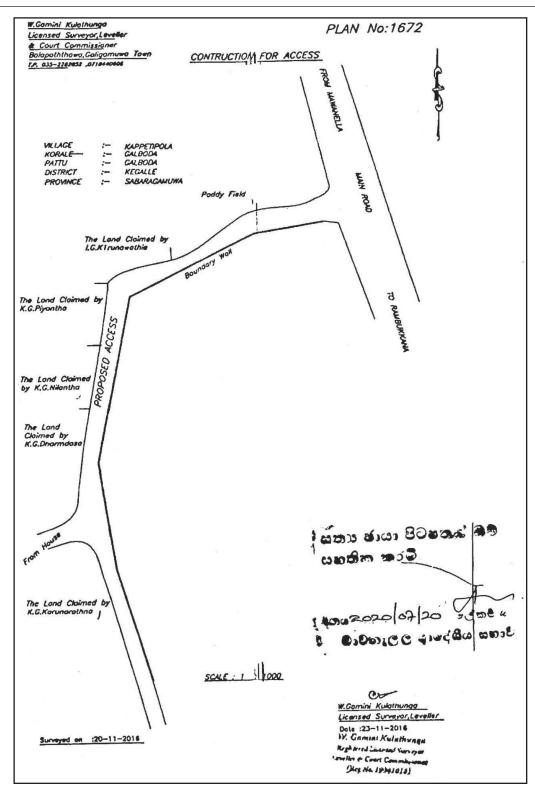
Boundary limit bund

The names of land owner and lands of right side of the road start to end :

Name of the land owner

Paddy field Mrs. I. G. K. Karunawathi Mr. K. G. Priyantha Mr. K. G. Nilantha Mr. K. G. Dharmadasa Mr. K. G. K. Karunarathna Name of lands

Damunukumbura Kurukudawaththa Kurukudawaththa Kurukudawaththa Kurukudawaththa



09-248/3

#### MAWANELLA PRADESHIYA SABHA

#### Informing under Section 21(1) and 24(2) of the Pradeshiya Sabha Act, No. 15 of 1987

THIS is inform that according Socialist Republic of Sri Lanka *Gazette* publication of No. 2137 on the date of 16th of August 2019 under the Provincial Council informative order by the Mawanella Pradeshiya Sabha according to the 1987 Pradeshiya Sabha Act of 15 and article of 24(1) and 24(2) decleration of ownership of road those are belongs to Pradeshiya Sabha were registered give information in the Schedule 02 further on any objection the roads are owned entitled to maintain by Sabha.

CHANDANA KUMARA JAYAWANDALA, Chairman, Pradeshiya Sabha Mawanella.

Office of Mawanella Pradeshiya Sabha, 30th of June 2020.

#### SCHEDULE 02

Name of the Road	- The road from Korawakka colony and through pansal waththa to Endarugolla waththa road
	Todu
The Road Commence and end	- The road from Korawakka colony and through pansal waththa to Endarugolla waththa
Length of the Road	- 410 feet
Width	- 08 feet
Grama Niladari Division	- 18 - Lewke

Names of the lands and their owners that lies to the left of the road from the start to the end :

Name of owners	Name of lands
Ven. Madhowita Paghghananda	Pansal waththa (Tikkadeniya)
Mr. B. M. Maithreepala	Imbulgahadeniya waththa

Names of the lands and their owners that lies to the right of the road from the start to the end :

Name of owners

Ven. Madhowita Paghghananda Korawakke Colony Government land Name of lands

Pansal waththa (Tikkadeniya)

09-248/4

## MAWANELLA PRADESHIYA SABHA

#### Informing under Section 21(1) and 24(2) of the Pradeshiya Sabha Act, No. 15 of 1987

THIS is inform that according Socialist Republic of Sri Lanka *Gazette* publication of No. 2137 on the date of 16th of August 2019 under the Provincial Council informative order by the Mawanella Pradeshiya Sabha according to the 1987 Pradeshiya

Sabha Act of 15 and article of 24(1) and 24(2) decleration of ownership of road those are belongs to Pradeshiya Sabha were registered give information in the Schedule 01 further on any objection the roads are owned entitled to maintain by Sabha.

CHANDANA KUMARA JAYAWANDALA, Chairman, Pradeshiya Sabha Mawanella.

Office of Mawanella Pradeshiya Sabha, 30th of June 2020.

## SCHEDULE 01

Name of the Road	- (Food Sell Road) in the middle of Hapukandaliyadda paddy field land and is in front of Beminiwaththa vidyalaya playground in the Mawanella Hemmathagama main road
The Road from start to end	- The road from Mawanella Hemmathagama road to Hapukandaliyadda paddy field land.
Grama Niladari Division	- 31-B Nankurugama
Length of the Road	- 110 feet
Width of the Road	- The distance of 15 feet is 27 feet and other distance of 95 feet width is 20 feet.

Names of the lands and their owners that lies to the left of the road from the start to the end :

Name of owners	Name of lands
Mr. P. G. R. Senavirathna Banda	Hapukandaliyadda Plot No. 04
Mr. P. G. R. Rambanda	Hapukandaliyadda Plot No. 03
Mr. P. G. R. Ariyarathna	Hapukandaliyadda Plot No. 02
Mr. P. G. R. Senavirathna Banda	Hapukandaliyadda Plot No. 01

Names of the lands and their owners that lies to the right of the road from the start to the end :

Name of owners

Mr. P. G. R. W. S. B. Gajanayake

Name of lands

The land Plans K/662 plot Number 06 of Land Surveyor General

09 - 248 / 5

#### MAWANELLA PRADESHIYA SABHA

#### Informing under Section 21(1) and 24(2) of the Pradeshiya Sabha Act, No. 15 of 1987

THIS is inform that according Socialist Republic of Sri Lanka *Gazette* publication of No. 2153 on the date of 06th of December 2019 under the Provincial Council informative order by the Mawanella Pradeshiya Sabha according to the 1987 Pradeshiya Sabha Act of 15 and article of 24(1) and 24(2) deceleration of ownership of road those are belongs to Pradeshiya

Sabha were registered give information in the Schedule 06 further on any objection the roads are owned entitled to maintain by Sabha.

CHANDANA KUMARA JAYAWANDALA, Chairman, Pradeshiya Sabha Mawanella.

Name of lands

Office of Mawanella Pradeshiya Sabha, 30th of June 2020.

#### SCHEDULE 06

Name of the Road	-	The road from Aranaya	ke Mawanella main road to Kurumbaullehena Road
The Road from start to end	-	The road from Aranaya	ke Mawanella main road to Kurumbaullehena Road
Grama Niladari Division	-	Kappagoda Division	
The Length and width of the Road	-	Length : 645 feet	Width : 12 feet

The Names of land owner and lands of leftside of the road start to end :

Name of the land owner

#### Mr. G. G. Rathnasiri Kurumbaullehena Mr. R. M. S. W. Retigala Kurumbaullehena Mr. N. W. S. N. Bandara Kurumbaullehena Mr. B. L. P. S. Bowela Kurumbaullehena Mr. R. G. Ananda Bandara Kurumbaullehena Mrs. L. Wasantha Manikkam Kurumbaullehena Mr. K. D. P. R. K. Wijesiri Kurumbaullehena Mr. U. G. S. Prasanna Samanthilaka Kurumbaullehena Mr. M. Shanuka Sandaruwan Kusum Siri Kurumbaullehena Mr. K. G. R. D. S. K. Dharmadasa Kurumbaullehena Kurumbaullehena Mr. R. M. Sumeda Ritigala

The Names of land owner and lands of right side of the road start to end :

Name of the land owner	Name of lands
Mr. A. G. Ranjith Wasantha	Kurumbaullehena
Mr. H. G. J. N. Kumara	Kurumbaullehena
Mr. M. A. Thilakarathna	Kurumbaullehena
Mr. P. R. Wijekoon Banda	Kurumbaullehena
Ven. Selawa Sasana Wimalanayake Himi	Kurumbaullehena
Mr. G. G. W. M. Wijesena	Kurumbaullehena
Mr. B. P. Ranasinghe	Kurumbaullehena
Mr. R. P. K. Senavirathna	Kurumbaullehena

09-248/6

## MAWANELLA PRADESHIYA SABHA

#### Informing under Section 21(1) and 24(2) of the Pradeshiya Sabha Act, No. 15 of 1987

THIS is inform that according Socialist Republic of Sri Lanka *Gazette* publication of No. 2153 on the date of 06th of December 2019 under the Provincial Council informative order by the Mawanella Pradeshiya Sabha according to the 1987 Pradeshiya Sabha Act, of 15 and article of 24(1) and 24(2) decleration of ownership of road those are belongs to Pradeshiya Sabha were registered give information in the Schedule 04 further on any objection the roads are owned entitled to mantain by Sabha.

CHANDANA KUMARA JAYAWANDALA, Chairman, Pradeshiya Sabha Mawanella.

Office of Mawanella Pradeshiya Sabha, 30th of June 2020.

#### SCHEDULE 04

Name of the Road	- The road from Colombo Kandy main road to Yatipolamulawaththa Road
The Road from start to end	- The road from Colombo Kandy main road to Yatipolamulawaththa Road
Grama Niladari Division	- Beligammana Division
The Length and width of the Road	- Length : 60 meter
	- Width : until 40 meters 15 feet and balance in 20 meter is 10 feet

The Names of land owner and lands of left side of the road start to end :

Name of the land owner

Mr. Lional Perera Mrs. K. A. Violet Kusuma Name of lands

Yatipolamulawaththa Yatipolamulawaththa

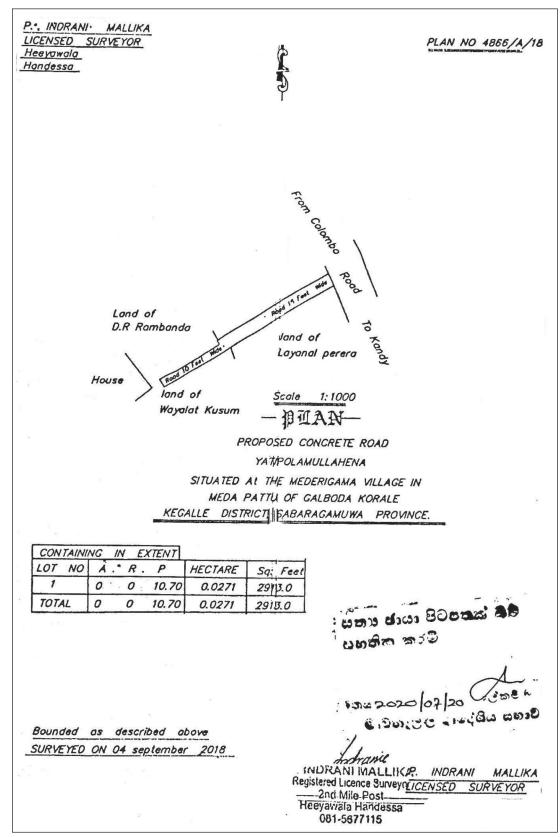
The Names of land owner and lands of right side of the road start to end :

Name of the land owners

Name of lands

Mr. D. R. Rambanda

Yatipolamulawaththa



09-248/7

#### MAHARA PRADESHIYA SABHA

UNDER the criteria prescribed in the Section No. 146 of the Pradeshiya Sabha Act, of No. 15 of 1987, it is hereby notified to the general public that the Assessment book comprising of the assessment of all the immovable properties for the new year in the jurisdiction of Mahara Pradeshiya Sabha, will be displayed for inspection free of charge in places mentioned below during the prescribed time limit given below. If there are any complaints with regard to the notice of assessment dispatched to each and every owner of a property, such complaints should be sent to the Chairman, Mahara Pradeshiya Sabha, Pahala Karagamuna, Kadawatte by registered post within thirty days from the date of receipt of such assessment or else they can personally hand them over to the office on working days of the week during the prescribed time limit between 08.30 a. m. to 04.30 p. m.. If complaints received after the deadline, such complaints will be rejected.

It is also notified that the permission to inspect facts with regards to any assessment in the annual assessment book will be given to the owner of such property being inspected or a person residing in the property lawfully. And hence, a person coming to inspect the assessment book, should be prepared to establish his identity.

Address of the place where the assessment book being displayed :

- 01. No. 1, Mahara Sub-office, Dhelpe Junction Ragama Road, Kadawatte
- 02. No. 2, Naramwela, Sub office, Rammuthugala, Kadawatte
- 03. No. 3, Uruwalperuwa, Sub-office, Mulwathuhiripitiya, Buthpitiya

*Time and date of inspection of assessment book* 14.10.2020 - 13.11.2020

From 08.30 a. m. to 04.30 p. m. on working days of the week.

A. A. SUDEEMA CHANDANI, Chairman, Mahara Pradeshiya Sabha.

Mahara Pradeshiya Sabha, 10th of September, 2020.

09-636/1

## MAHARA PRADESHIYA SABHA

UNDER the direction of the Minister in charge of the subject of Local Government of the Western Province, by virtue of the powers vested in the Mahara Pradeshiya Sabha under Sub-section (1) of Section 134 of the Pradeshiya Sabha Act, of No. 15 of 1987, it is hereby notified to the general public that the following proposal was passed to assess the annual assessment of immovable properties in the jurisdiction of the Mahara Pradeshiya Sabha and implement the new annual assessment in accordance with the decision No. ( $_{\odot}$ ) (01) 01 taken on 13.08.2020 by the Mahara Pradeshiya Sabha. It is also notified that the 134th and 146th clauses of the above said Pradeshiya Sabha Act were fully followed in doing the assessment.

A discount of ten (10) percent of the amount of tax can be obtained if the full amount of tax for the above year is paid on or before 31st of January 2021 while a discount of five (5) percent of the amount of a quarter can be obtained if it is paid before the end of first month of the said quarter.

Further, it is also notified that the discount concerned could only be obtained provided that the full amount of outstanding tax of the previous year is settled.

A. A. SUDEEMA CHANDANI, Chairman, Mahara Pradeshiya Sabha.

Mahara Pradeshiya Sabha, 10th of September, 2020.

#### PROPOSAL

Under the direction of the Minister in charge of the subject of Local Government of the Western Province, by the virtue of powers vested under Section 146 of Pradeshiya Sabha Act of No. 15 of 1985, Mahara Pradeshiya Sabha proposes to assess the immovable properties and such properties coming in the jurisdiction of Mahara Pradeshiya Sabha in accordance with their class and categories and to pass the new annual assessment in accordance with the above section.

By virtue of powers vested in Pradeshiya Sabha under Sub-section (1) of Section 134 of the above Act, the Pradeshiya Sabha prescribes a tax of five (5) percent of the assessment of houses, buildings, lands and houses except paddy lands for the assessment year 2021; and

Further, the Mahara Pradeshiya Sabha also proposes that an order under Sub-section (6) of Section 134 concerned be made that the above tax should be paid in four equal terms ending in March 31, June 30, September 30 and December 31 of the year concerned.

09-636/2